
GEOGRAPHIC LOCATION

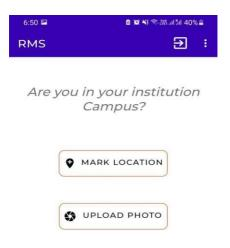
Step1: Download NCTE ITEP App from Google Play Store.

Step2: Login App using your Application Sequence No and your login credentials.

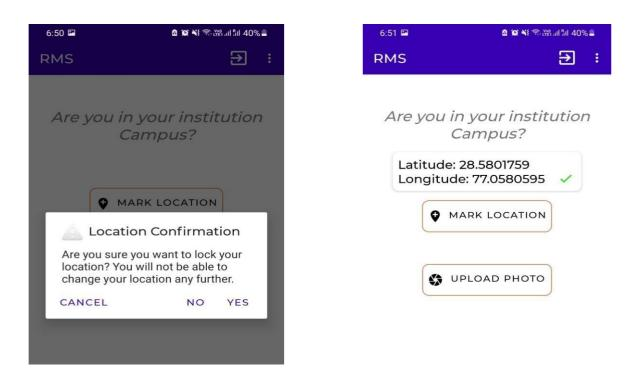


Step3: You will see the dashboard after login with two options:

1) Mark Location 2) Upload Photo



Step4: Click on Mark Location to save your institution location in the Application.



Step5: Please visit ITEP Application and check your coordinates details.

NCTE	= Online Transition & Recognition	n System	WELCOME - TEST	2526202402011000) 😃
Dashboard	GEOGRAPHIC LOCATION			0
Institution's Profile	GEOGRAPHIC LOCATION (GIS Location Can Be Uploaded U	king NCTE ITEP Mobile App. You Have To Download The NCTE-ITEP APP From Goog	ile Play Store Click Here To Download (TEP Mobile APP	£.2
Parent Organization Detail	Latitude 28.5802356	Longitude 77.058038	Date 28 Sep 2021 01:54 PM	
Existing Teacher Education Programme				
Applying for Discipline				Save and Next
Other than Teacher Education Programme(s				
Land Details				
Land Mutation				
Building Plan				
Building Completion				
Other Information				
GIS Information				
Upload Photo				
Court Matters				
Submit Payment				
Logout				

Step6: Now click on Upload Photo to update your institution photos.

← Photo	
Upload Photo	
Front View	\checkmark
Rear View	
Multipurpose Hall	\checkmark
Library	
Labl	
Lab2	
Lab3	
Playground	

Step7: Please visit ITEP Application and check your uploaded photos.

	= Online Transition & Recognition System			WELCOME - TES	WELCOME - TEST(2526202402011000)	
Dashboard	PHOTO OF INSTITUTE'S	BUILDING (Photos Can Be U	ploaded Using NCTE ITEP Mobile App. You Have To Download The N	ACTE-ITEP APP From Google Play Store Clic	k Here To Download ITEP Mobile A	NPP. (11)
Parent Organization Detail	Picture Name	Mandatory	Picture	Latitude	Longitude	Action
Existing Teacher Education Programme Applying for Discipline Other than Teacher Education Programme(s	Front View	Yes		28.580236	77.0580343	Delete
Land Details	Rear View	Yes		258963147	86963147	Delete
Other Information GIS Information Upload Photo Court Matters O	Multipurpose Hall	Yes		28.5802351	77.0580335	Delete
Court Matters	Library	Yes	LEGAM	28.5802002	77.0579952	Delete